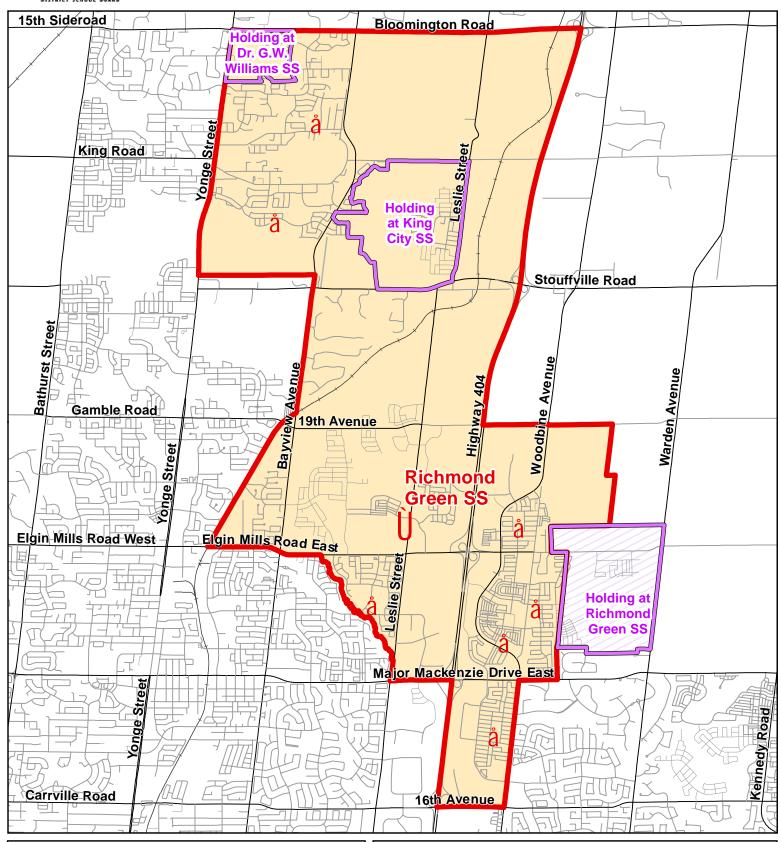
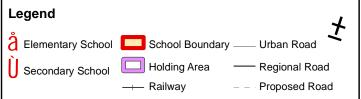


Richmond Green SS, City of Richmond Hill





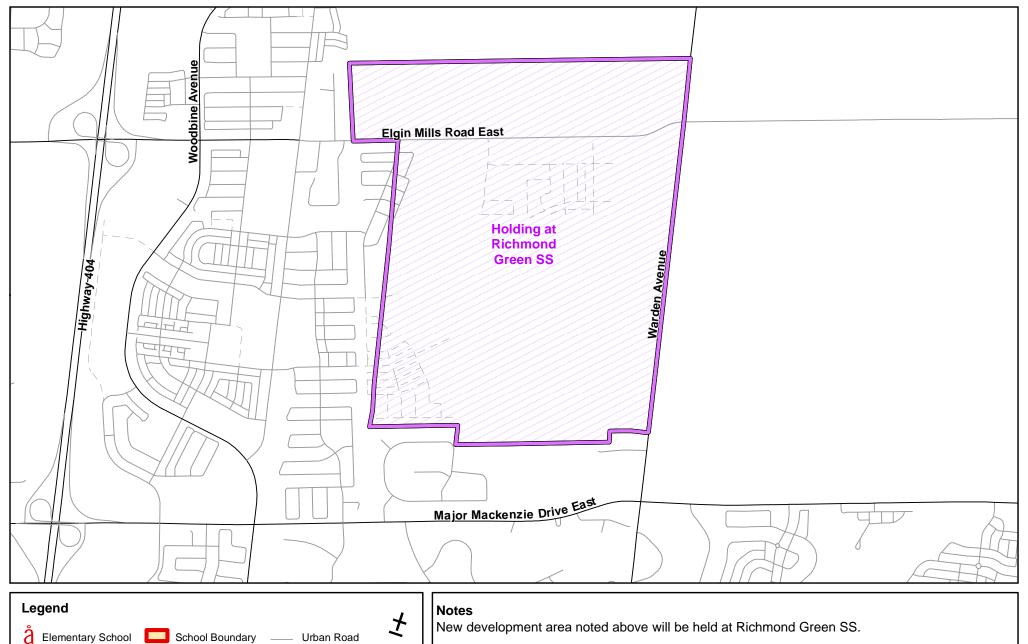
Notes

Within the boundary, two areas have been designated to hold at Dr. G.W. Williams SS and King City SS. New development area west of Warden Avenue and north of Major Mackenzie Drive East will be held at Richmond Green SS

Boundary Approved: May 2020 Map Updated: September 2022



Holding Area at Richmond Green SS, City of Markham



Boundary Approved: January 2005

Map Updated: September 2022

Produced by Planning & Property Development Services, Copyright © YRDSB, Copyright © Base Map layers from Region of York, 2022.

Regional Road

Proposed Road

Holding Area

--- Railway

Secondary School